

Planning
Committee Meeting

07 December 2021



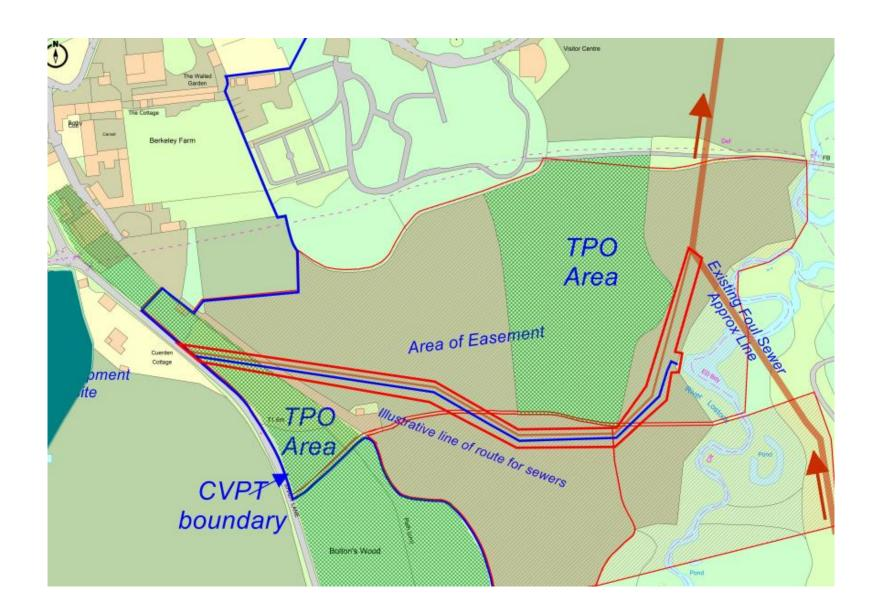
Item 3j

21/00839/FUL

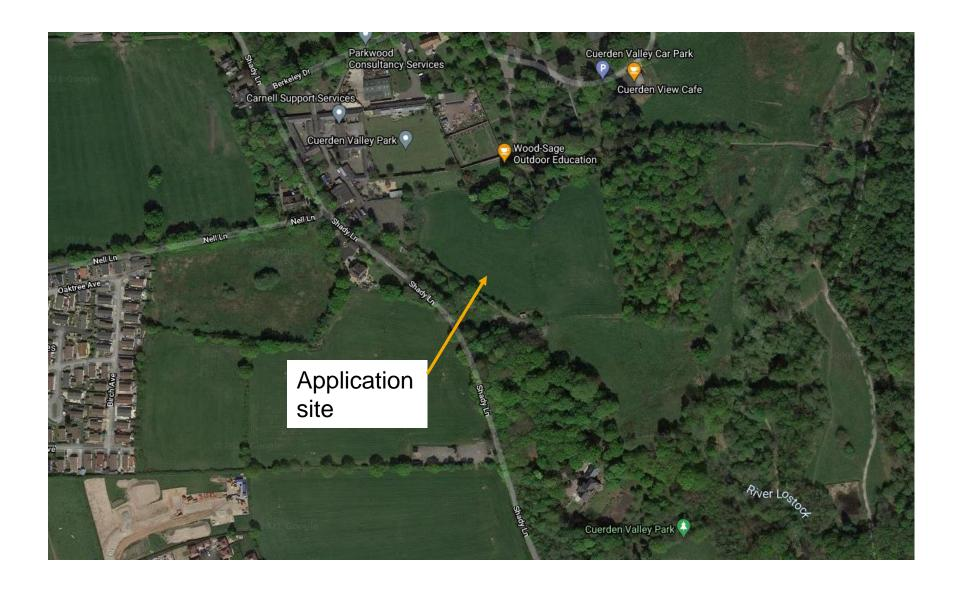
Cuerden Valley Park, Shady Lane, Cuerden

Excavation of a trench and the installation of separate surface and foul water drains between Shady Lane and the River Lostock to serve a residential development off Nell Lane

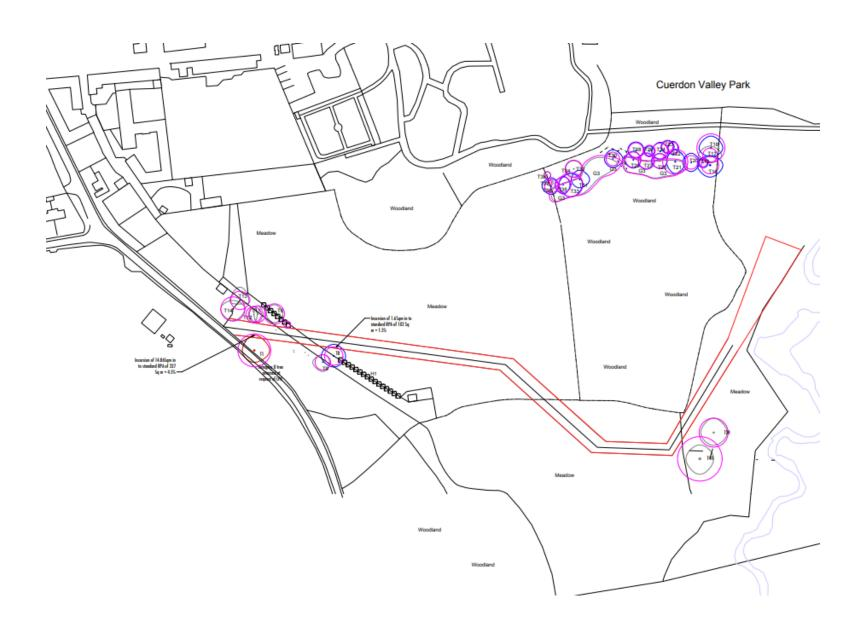
Location Plan



Aerial photo



Tree Protection Plan



Tree Mitigation Plan



Shady Lane



Site side of Shady Lane



Site side of Shady Lane



Site photo



Site photo



Approximate position of outfall

